PM: Annie



**SEMINOLE COUNTY** PLANNING & DEVELOPMENT DIVISION 1101 EAST FIRST STREET, ROOM 2028 SANFORD, FLORIDA 32771

Received: 7/26/24

24-55200003

Paid: 7/26/24

PROJ. #:

(407) 665-7371 EPLANDESK@SEMINOLECOUNTYFL.GOV

## **SUBDIVISION**

### ALL INFORMATION MUST BE PROVIDED FOR APPLICATION TO BE CONSIDERED COMPLETE

APPLICATION TYPES/FEES	
☐ PRELIMINARY SUBDIVISION PLAN (PSP)	\$1,500.00 + \$15.00 PER LOT (\$3,500 MAX. FEE)
FINAL ENGINEERING (FE)	\$4,000.00 + \$25.00 PER LOT (\$6,500 MAX. FEE)
☐ FINAL PLAT (FP)	\$1,500.00
MINOR PLAT (RESIDENTIAL: MAX 4 LOTS – COMMERCIAL: MAX 2 LOTS)	\$1,500.00 + \$75.00 PER LOT (CREDIT OF \$110 GIVEN IF PRE-EVAL APPROVED WITHIN 1 YEAR)
PROPERTY	
SUBDIVISION NAME: Wilderness States Estates	
PARCEL ID #(S): 21-20-32-300-0340-0000 21-20-32-300-0350-0000 15-20-32-5BC-0000-0370 15-20-32-5BC-0000-0360	
NUMBER OF LOTS: 9 SINGLE FAMILY TOWNHOMES	COMMERCIAL INDUSTRIAL OTHER
ARE ANY TREES BEING REMOVED? YES NO (IF YES, ATTACH COM	PLETED ARBOR APPLICATION IN FINAL ENGINEERING)
WATER PROVIDER: Individual Wells SEWER PROVIDE	ER: Individual Septic Systems
ZONING: A-5 FUTURE LAND USE: R-5 TOTAL ACREAGE	53.68 E: <del>54.70 AC</del> BCC DISTRICT: 2
APPLICANT EPLAN PRIVILEGE	S: VIEW ONLY UPLOAD NONE
NAME: Daniel Bourque COMPANY: A	ulion Homes, LLC
ADDRESS: 295 Geneva Drive	
CITY: Oviedo STATE: FL	ZIP: 32765
PHONE: (407) 739-2167 EMAIL: Dann	y@AulinHomes.com

CONSULTANT	EPLAN PRIVILEGES: VIEW ONLY UPLOAD NONE
NAME: Thomas H. Skelton, PE	COMPANY: American Civil Engineering Co.
ADDRESS: 207 N. Moss Road, Suite 211	
CITY: Winter Springs	STATE: FL ZIP: 32708
PHONE: (407) 461-7334	EMAIL: tomskelton468@gmail.com
OWNER(S)	
NAME(S): Applicant	
ADDRESS:	
CITY:	STATE: ZIP:
PHONE:	EMAIL:
CONCURRENCY REVIEW MANAGEMENT SYS	STEM (SELECT ONE)
☐ I hereby declare and assert that the aforementioned	d proposal and property described are covered by a valid previously r Concurrency determination as identified below: (Please attach a
Vesting Certificate/Test Notice Number:	Date Issued:
development process and understand that only u	e attached. I wish to encumber capacity at an early point in the pon approval of the Development Order and the full payment of ate of Concurrency issued and entered into the Concurrency
Engineering submittal. (Minor Plat and Final Eng	nation for the above listed property until a point as late as Final ineering require Concurrency Test Review). I further specifically a the subject property will be required to undergo Concurrency the future.
an H. cattle	07/24/2024

SIGNATURE OF OWNER/AUTHORIZED AGENT

(PROOF OF PROPERTY OWNER'S AUTHORIZATION IS REQUIRED IF SIGNED BY SOMEONE OTHER THAN THE PROPERTY OWNER)

DATE

### OWNER AUTHORIZATION FORM

An authorized applicant is defined as: The property owner of record; or An agent of said property owner (power of attorney to represent and bind the property owner must be submitted with the application); or Contract purchase (a copy of a fully executed sales contract must be submitted with the application containing a clause or clauses allowing an application to be filed). I, <u>Christopher Schultz / CKS Aulin Land Holdings, LLC</u>, the owner of record for the following described property [Parcel ID Number(s)] 21-20-32-300-0340-0000 & 21-20-32-300-0350-0000 15-20-32-5BC-0000-0370 hereby designates

Thomas H. Skelton, PE / American Civil Engineering Co to act as my authorized agent for the filing of the attached application(s) for: ☐ Alcohol License ☐ Arbor Permit □ Construction Revision Final Engineering ☐ Final Plat ☐ Future Land Use Amendment ☐ Lot Split/Reconfiguration ☐ Minor Plat Preliminary Subdivision Plan □ Rezone ☐ Site Plan ☐ Special Event ☐ Special Exception ☐ Temporary Use Permit □ Vacate ☐ Variance OTHER: and make binding statements and commitments regarding the request(s). I certify that I have examined the attached application(s) and that all statements and diagrams submitted are true and accurate to the best of my knowledge. Further, I understand that this application, attachments, and fees become part of the Official Records of Seminole County, Florida and are not returnable. 11/20/23 Property Owner's Signature Christopher Schultz Property Owner's Printed Name STATE OF FLORIDA Jeminole SWORN TO AND SUBSCRIBED before me, an officer duly authorized in the State of Florida to take acknowledgements, appeared Christopher Schultz □ by means of physical presence or □ online notarization; and □ who is personally known to me or □ who has produced

> Notary Public State of Florida Lindsey N DeSoto My Cemmission HH 371791 Expires 3/9/2027

sworn an oath on this

Modery Public

as identification, and who executed the foregoing instrument and



Department of State / Division of Corporations / Search Records / Search by Entity Name /

### **Detail by Entity Name**

Florida Limited Liability Company

### CKS AULIN LAND HOLDINGS, LLC

**Filing Information** 

 Document Number
 L23000036945

 FEI/EIN Number
 92-2038782

 Date Filed
 01/26/2023

State FL

Status ACTIVE

**Principal Address** 

312 AULIN AVENUE OVIEDO, FL 32765

**Mailing Address** 

312 AULIN AVENUE OVIEDO, FL 32765

Registered Agent Name & Address

CHRISTOPHER K. SCHULTZ 312 AULIN AVENUE OVIEDO, FL 32765

Authorized Person(s) Detail

Name & Address

Title MGR

#### CHRISTOPHER K. SCHULTZ

312 AULIN AVENUE OVIEDO, FL 32765

Title CFO

Angela , Ward 312 AULIN AVENUE OVIEDO, FL 32765

#### **Annual Reports**

**Report Year** Filed Date 2024 02/05/2024

### **Document Images**

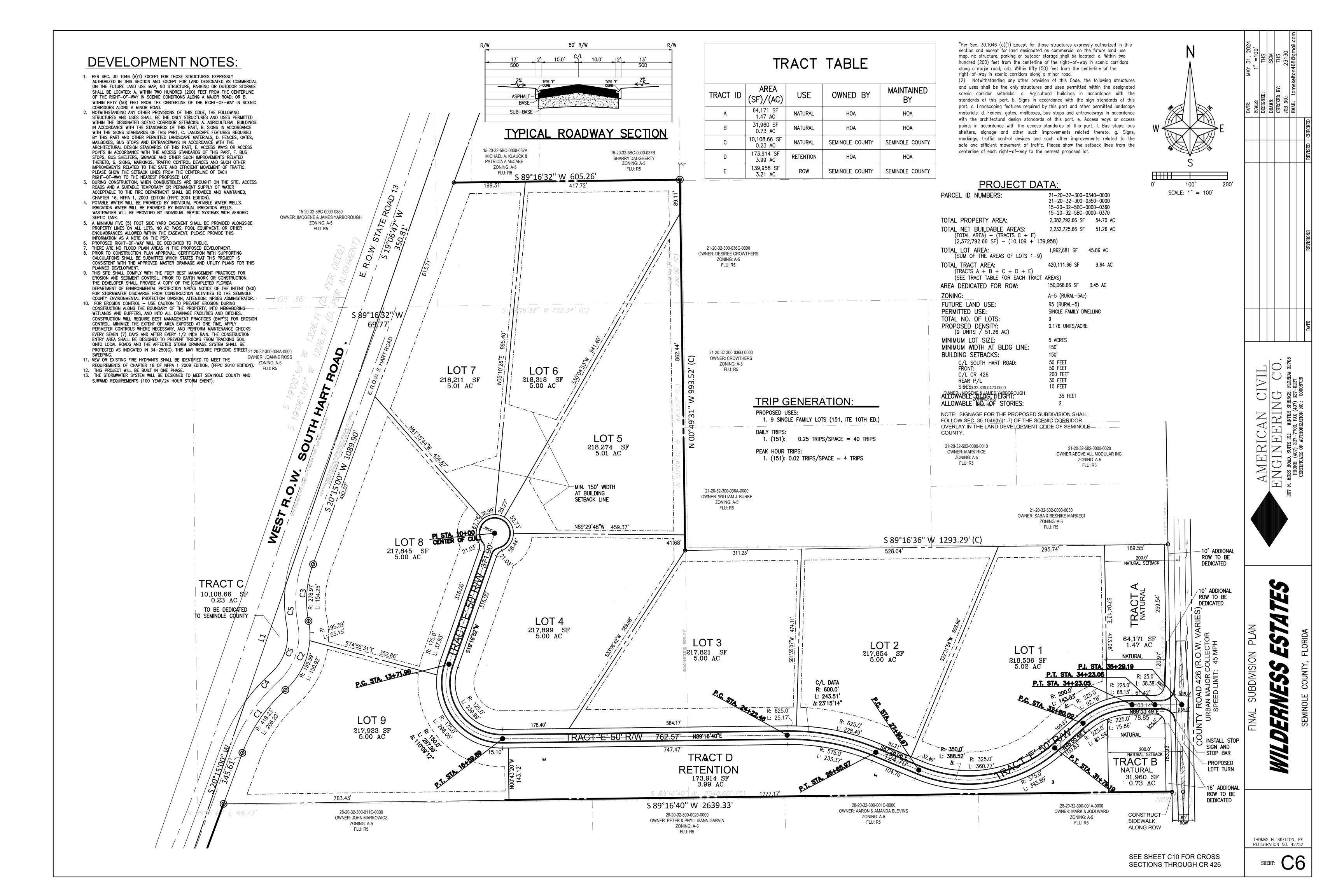
02/05/2024 -- ANNUAL REPORT

View image in PDF format

01/26/2023 -- Florida Limited Liability

View image in PDF format

Florida Department of State, Division of Corporations





Parcel: 21-20-32-300-0340-0000

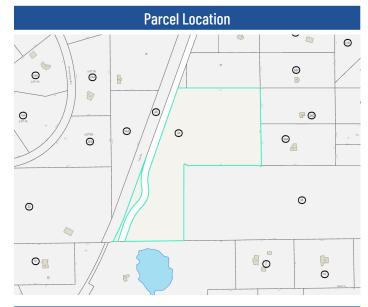
Property Address:

Owners: CKS AULIN LAND HOLDINGS LLC

2024 Market Value \$451,490 Assessed Value \$451,490

2023 Tax Bill \$3.99

Vacant Residential property has a lot size of 19.63 Acres



Site View

Parcel Information			
Parcel	21-20-32-300-0340-0000		
Property Address			
Mailing Address	312 AULIN AVE OVIEDO, FL 32765-9314		
Subdivision			
Tax District	01:County Tax District		
DOR Use Code	00:Vacant Residential		
Exemptions	None		
AG Classification	No		

Value Summary				
	2024 Working Values	2023 Certified Values		
Valuation Method	Cost/Market	Cost/Market		
Number of Buildings	0	0		
Depreciated Building Value	\$0	\$0		
Depreciated Other Features	\$0	\$0		
Land Value (Market)	\$451,490	\$300		
Land Value Agriculture	\$0	\$0		
Market Value	\$451,490	\$300		
Portability Adjustment	\$0	\$0		
Save Our Homes Adjustment/Maximum Portability	\$0	\$0		
P&G Adjustment	\$0	\$0		
Non-Hx 10% Cap (AMD 1)	\$0	\$0		
Assessed Value	\$451.490	\$300		

2023 Certified Tax Summary			
Tax Amount w/o Exemptions	\$3.99		
Tax Bill Amount	\$3.99		
Tax Savings with Exemptions	\$0.00		

Note: Does NOT INCLUDE Non Ad Valorem Assessments

Owner(s)	
Name - Ownership Type	

CKS AULIN LAND HOLDINGS LLC

SEC 21 TWP 20S RGE 32E SW 1/4 OF SE 1/4 (LESS SE 1/4 + LOT DESC IN ORB 77 PB 240 & PT NWLY OF FORMER FLAGLER TRAIL & RD)

Taxes			
Taxing Authority	Assessed	Exempt Amount	Taxable
COUNTY GENERAL FUND	\$451,490	\$0	\$451,490
Schools	\$451,490	\$0	\$451,490
FIRE	\$451,490	\$0	\$451,490
ROAD DISTRICT	\$451,490	\$0	\$451,490
SJWM(Saint Johns Water Management)	\$451,490	\$0	\$451,490

Sales					
Deed Type	Date	Sale Amount	Book / Page	Sale Type	Qualified?
WARRANTY DEED	5/16/2023	\$1,575,000	10439/1391	Improved	Yes
QUIT CLAIM DEED	5/9/2022	\$100	10236/0078	Vacant	No
WARRANTY DEED	8/1/1988	\$350,000	01988/0940	Vacant	No

Land			
Units	Rate	Assessed	Market
19.63 Acres	\$23,000/Acre	\$451,490	\$451,490

Building Information		
#		
Use		
Year Built*		
Bed		
Bath		
Fixtures		
Base Area (ft²)		
Total Area (ft²)		
Constuction		
Replacement Cost		
Assessed		

Building

<sup>\*</sup> Year Built = Actual / Effective

Permits				
Permit #	Description	Value	CO Date	Permit Date

Extra Features				
Description	Year Built	Units	Cost	Assessed

Zoning		
Zoning	A-5	
Description	Rural-5Ac	
Future Land Use	R5	
Description	Rural-5	

Political Representation		
Commissioner	District 2 - Jay Zembower	
US Congress	District 7 - Cory Mills	
State House	District 36 - Rachel Plakon	
State Senate	District 10 - Jason Brodeur	
Voting Precinct	Precinct 19	

School Districts		
Elementary	Geneva	
Middle	Chiles	
High	Oviedo	

Utilities		
Fire Station #	Station: 42 Zone: 421	
Power Company	FPL	
Phone (Analog)	AT&T	
Water		
Sewage		
Garbage Pickup		
Recycle		
Yard Waste		
Hauler #		



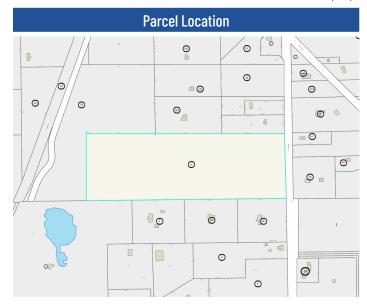
Parcel: 21-20-32-300-0350-0000

Property Address:

Owners: CKS AULIN LAND HOLDINGS LLC

2024 Market Value \$673,900 Assessed Value \$673,900 2023 Tax Bill \$2,963.32 Tax Savings with Non-Hx Cap \$629.84

Vacant Residential property has a lot size of 29.30 Acres



**Site View** 

Parcel Information			
Parcel	21-20-32-300-0350-0000		
Property Address			
Mailing Address	312 AULIN AVE OVIEDO, FL 32765-9314		
Subdivision			
Tax District	01:County Tax District		
DOR Use Code	00:Vacant Residential		
Exemptions	None		
AG Classification	No		

Value Summary				
	2024 Working Values	2023 Certified Values		
Valuation Method	Cost/Market	Cost/Market		
Number of Buildings	0	0		
Depreciated Building Value	\$0	\$0		
Depreciated Other Features	\$0	\$0		
Land Value (Market)	\$673,900	\$270,000		
Land Value Agriculture	\$0	\$0		
Market Value	\$673,900	\$270,000		
Portability Adjustment	\$0	\$0		
Save Our Homes Adjustment/Maximum Portability	\$0	\$0		
P&G Adjustment	\$0	\$79,425		
Non-Hx 10% Cap (AMD 1)	\$0	\$0		
Assessed Value	\$673,900	\$190,575		

2023 Certified Tax Summary			
Tax Amount w/o Exemptions	\$3,593.16		
Tax Bill Amount	\$2,963.32		
Tax Savings with Exemptions	\$629.84		

Note: Does NOT INCLUDE Non Ad Valorem Assessments

		S	

Name - Ownership Type

CKS AULIN LAND HOLDINGS LLC

SEC 21 TWP 20S RGE 32E E 3/4 OF S 1/4 OF SE 1/4 + BEG 12 FT W OF SE COR OF SW 1/4 OF SW 1/4 OF SW 1/4 OF SE 1/4 RUN E 12 FT N 664.88 FT W 25 FT SELY TO POB

Taxes			
Taxing Authority	Assessed	Exempt Amount	Taxable
COUNTY GENERAL FUND	\$673,900	\$0	\$673,900
Schools	\$673,900	\$0	\$673,900
FIRE	\$673,900	\$0	\$673,900
ROAD DISTRICT	\$673,900	\$0	\$673,900
SJWM(Saint Johns Water Management)	\$673,900	\$0	\$673,900

Sales					
Deed Type	Date	Sale Amount	Book / Page	Sale Type	Qualified?
WARRANTY DEED	5/16/2023	\$1,575,000	10439/1391	Improved	Yes
QUIT CLAIM DEED	5/9/2022	\$100	10236/0078	Vacant	No
WARRANTY DEED	8/1/1988	\$350,000	01988/0940	Vacant	No

Land			
Units	Rate	Assessed	Market
29.30 Acres	\$23,000/Acre	\$673,900	\$673.900

	Building Information		
#			
Use			
Year Built*			
Bed			
Bath			
Fixtures			
Base Area (ft²)			
Total Area (ft²)			
Constuction			
Replacement Cost			
Assessed			

\* Year Built = Actual / Effective

Building

Permits				
Permit #	Description	Value	CO Date	Permit Date

Extra Features				
Description	Year Built	Units	Cost	Assessed

Zoning				
Zoning	A-5			
Description	Rural-5Ac			
Future Land Use	R5			
Description	Rural-5			

Political Representation			
Commissioner	District 2 - Jay Zembower		
US Congress	District 7 - Cory Mills		
State House	District 36 - Rachel Plakon		
State Senate	District 10 - Jason Brodeur		
Voting Precinct	Precinct 19		

School Districts			
Elementary	Geneva		
Middle	Chiles		
High	Oviedo		

Utilities			
Fire Station #	Station: 42 Zone: 421		
Power Company	FPL		
Phone (Analog)	AT&T		
Water			
Sewage			
Garbage Pickup			
Recycle			
Yard Waste			
Hauler #			



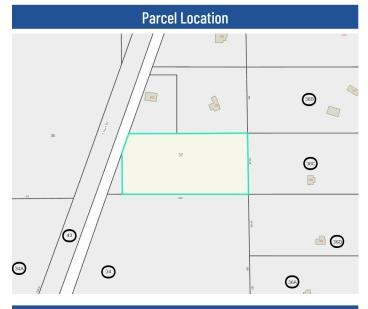
Parcel: 15-20-32-5BC-0000-0370

Property Address:

Owners: CKS AULIN LAND HOLDINGS LLC

2024 Market Value \$218,832 Assessed Value \$218,832 2023 Tax Bill \$1,862.50 Tax Savings with Non-Hx Cap \$807.03

Vacant Residential property has a lot size of 4.56 Acres



Site View

Parcel Information			
Parcel 15-20-32-5BC-0000-0370			
Property Address			
Mailing Address	312 AULIN AVE OVIEDO, FL 32765-9314		
Subdivision			
Tax District	01:County Tax District		
DOR Use Code	00:Vacant Residential		
Exemptions	None		
AG Classification	No		

Value Summary				
	2024 Working Values	2023 Certified Values		
Valuation Method	Cost/Market	Cost/Market		
Number of Buildings	0	0		
Depreciated Building Value	\$0	\$0		
Depreciated Other Features	\$0	\$0		
Land Value (Market)	\$218,832	\$200,596		
Land Value Agriculture	\$0	\$0		
Market Value	\$218,832	\$200,596		
Portability Adjustment	\$0	\$0		
Save Our Homes Adjustment/Maximum Portability	\$0	\$0		
P&G Adjustment	\$0	\$101,769		
Non-Hx 10% Cap (AMD 1)	\$0	\$0		
Assessed Value	\$218,832	\$98,827		

2023 Certified Tax Summary			
Tax Amount w/o Exemptions	\$2,669.53		
Tax Bill Amount	\$1,862.50		
Tax Savings with Exemptions	\$807.03		

Note: Does NOT INCLUDE Non Ad Valorem Assessments

0			

Name - Ownership Type

CKS AULIN LAND HOLDINGS LLC

S 330 FT LOT 37 E OF ST RD 13 GENEVA TRACT IN SEC 21 TWP 20 RGE 32 PB 2 PG 66

Taxes			
Taxing Authority	Assessed	Exempt Amount	Taxable
COUNTY GENERAL FUND	\$218,832	\$0	\$218,832
Schools	\$218,832	\$0	\$218,832
FIRE	\$218,832	\$0	\$218,832
ROAD DISTRICT	\$218,832	\$0	\$218,832
SJWM(Saint Johns Water Management)	\$218,832	<b>\$</b> 0	\$218,832

Sales					
Deed Type	Date	Sale Amount	Book / Page	Sale Type	Qualified?
WARRANTY DEED	5/16/2023	\$1,575,000	10439/1391	Improved	Yes
QUIT CLAIM DEED	5/9/2022	\$100	10236/0080	Vacant	No
WARRANTY DEED	12/1/1988	\$35,000	02025/0830	Vacant	Yes

Land			
Units	Rate	Assessed	Market
4.56 Acres	\$48.000/Acre	\$218.832	\$218.832

Building Information		
#		
Use		
Year Built*		
Bed		
Bath		
Fixtures		
Base Area (ft²)		
Total Area (ft²)		
Constuction		
Replacement Cost		
Assessed		

\* Year Built = Actual / Effective

Building

Permits				
Permit #	Description	Value	CO Date	Permit Date

Extra Features				
Description	Year Built	Units	Cost	Assessed

Zoning		
Zoning	A-5	
Description	Rural-5Ac	
Future Land Use	R5	
Description	Rural-5	

Political Representation		
Commissioner	District 2 - Jay Zembower	
US Congress	District 7 - Cory Mills	
State House	District 36 - Rachel Plakon	
State Senate	District 10 - Jason Brodeur	
Voting Precinct	Precinct 19	

School Districts		
Elementary	Geneva	
Middle	Chiles	
High	Oviedo	

Utilities		
Fire Station #	Station: 42 Zone: 421	
Power Company	FPL	
Phone (Analog)	AT&T	
Water		
Sewage		
Garbage Pickup		
Recycle		
Yard Waste		
Hauler #		



Parcel: 15-20-32-5BC-0000-0360

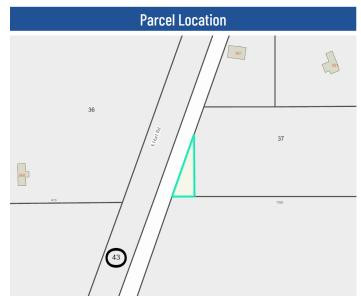
Property Address:

Owners: CKS AULIN LAND HOLDINGS LLC

2024 Market Value \$29,280 Assessed Value \$29,280

2023 Tax Bill \$150.18

Vacant Residential property has a lot size of 0.19 Acres



<b>~</b>	
Site	VIOU
- 211E	$v \mapsto w$
Oito	11011

Parcel Information		
Parcel	15-20-32-5BC-0000-0360	
Property Address		
Mailing Address	312 AULIN AVE OVIEDO, FL 32765-9314	
Subdivision	GENEVA TRACT 15-20-32	
Tax District	01:County Tax District	
DOR Use Code	00:Vacant Residential	
Exemptions	None	
AG Classification	No	

Value Summary				
	2024 Working Values	2023 Certified Values		
Valuation Method	Cost/Market	Cost/Market		
Number of Buildings	0	0		
Depreciated Building Value	\$0	\$0		
Depreciated Other Features	\$0	\$0		
Land Value (Market)	\$29,280	\$11,285		
Land Value Agriculture	\$0	\$0		
Market Value	\$29,280	\$11,285		
Portability Adjustment	\$0	\$0		
Save Our Homes Adjustment/Maximum Portability	\$0	\$0		
P&G Adjustment	\$0	\$0		
Non-Hx 10% Cap (AMD 1)	\$0	\$0		
Assessed Value	\$29,280	\$11,285		

2023 Certified Tax Summary		
Tax Amount w/o Exemptions \$150.18		
Tax Bill Amount	\$150.18	
Tax Savings with Exemptions	\$0.00	

Note: Does NOT INCLUDE Non Ad Valorem Assessments

_		
	wner	
	WHE	

Name - Ownership Type

CKS AULIN LAND HOLDINGS LLC

### LOT 36 E OF OLD SR 13 GENEVA TRACT IN SEC 21 TWP 20 RGE 32 PB 2 PG 66

Taxes			
Taxing Authority	Assessed	Exempt Amount	Taxable
COUNTY GENERAL FUND	\$29,280	\$0	\$29,280
Schools	\$29,280	\$0	\$29,280
FIRE	\$29,280	\$0	\$29,280
ROAD DISTRICT	\$29,280	\$0	\$29,280
SJWM(Saint Johns Water Management)	\$29,280	\$0	\$29,280

Sales					
Deed Type	Date	Sale Amount	Book / Page	Sale Type	Qualified?
WARRANTY DEED	5/16/2023	\$1,575,000	10439/1391	Improved	Yes
QUIT CLAIM DEED	5/9/2022	\$100	10236/0082	Vacant	No
WARRANTY DEED	12/1/1988	\$4,000	02024/1934	Vacant	Yes

Land			
Units	Rate	Assessed	Market
0.61 Acres	\$48,000/Acre	\$29,280	\$29,280

Building Information		
#		
Use		
Year Built*		
Bed		
Bath		
Fixtures		
Base Area (ft²)		
Total Area (ft²)		
Constuction		
Replacement Cost		
Assessed		

<sup>\*</sup> Year Built = Actual / Effective

Permits				
Permit #	Description	Value	CO Date	Permit Date

Building

Extra Features				
Description	Year Built	Units	Cost	Assessed

Zoning		
Zoning	A-5	
Description	Rural-5Ac	
Future Land Use	R5	
Description	Rural-5	

Po	olitical Representation
Commissioner	District 2 - Jay Zembower
US Congress	District 7 - Cory Mills
State House	District 36 - Rachel Plakon
State Senate	District 10 - Jason Brodeur
Voting Precinct	Precinct 19

School Districts		
Elementary	Geneva	
Middle	Chiles	
High	Oviedo	

Utilities			
Fire Station #	Station: 42 Zone: 421		
Power Company	FPL		
Phone (Analog)	AT&T		
Water			
Sewage			
Garbage Pickup			
Recycle			
Yard Waste			
Hauler #			



Seminole County Government
Development Services Department
Planning and Development Division
Credit Card Payment Receipt

If you have questions about your application or payment, please email us <a href="mailto:eplandesk@seminolecountyfl.gov">eplandesk@seminolecountyfl.gov</a> or call us at: (407) 665-7371.

### **Receipt Details**

**Date:** 7/26/2024 12:24:03 PM

**Project:** 24-55200003

**Credit Card Number:** 37\*\*\*\*\*\*\*2058

**Authorization Number: 256324** 

**Transaction Number:** 260724017-9C4F0E25-5FCA-462D-9923-D163B52B8701

Total Fees Paid: 4303.80

### **Fees Paid**

Description	Amount
FINAL SUBDIVISION	4225.00
CC CONVENIENCE FEE PZ	78.80
Total Amount	4303.80